







EOStat – Agriculture Poland: Services for Earth-Observation-based statistical information for agriculture and verification of farmers' obligations under CAP

Jędrzej Bojanowski¹, Edyta Woźniak², Kaupo Voormansik³, Sebastian Aleksandrowicz², Zbigniew Bochenek¹, Katarzyna Dąbrowska-Zielińska¹, Stanisław Lewiński², Radosław Malinowski², Jan Musiał¹, Marcin Rybicki², Tomasz Milewski⁴, Przemysław Slesiński⁴, Stanisław Sas⁵, and Artur Łączyński⁴

¹ Institute of Geodesy and Cartography, Warsaw, Poland ² Space Research Centre, Polish Academy of Sciences, Warsaw, Poland ³ Kappazeta, Tartu, Estonia ⁴ Statistics Poland, Warsaw, Poland ⁵ Agency for Restructuring and Modernisation of Agriculture, Warsaw, Poland

Project aim

The ESA EOStat project aims at providing evaluated and documented tools for automatic processing of satellite data for:

- acquisition of statistical information for agricultural production (for Statistics Poland)
- verification of farmers' obligations under the Common Agricultural Policy (for Agency for Restructuring and Modernisation of Agriculture)



In-situ data

- Field campaigns of Statistics Poland for 2017 and 2018 (> 500 fields for each region)
- Field campaigns of IGIK for 2018 at the Wielkopolska JECAM site (60 fields)
- Farmers' declarations (thousands of samples)

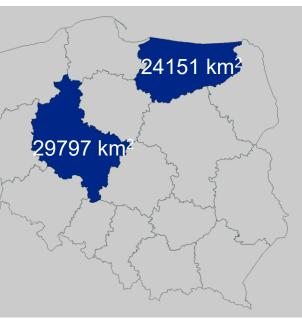
Crop types

Winter wheat Oat Spring wheat Rye Winter triticale Buckwheat Spring triticale Rapeseed Winter barley Maize Spring barley Grasslands

Area and period of interest

Two testing NUTS-2 areas (Wielkopolskie, Warmińsko-Mazurskie) in 2017-2018

National scale in 2019





For training/validation fields, to the field geometry from ARMA (declarations, LPIS), we assigned a crop type attribute from in-situ data. Then we applied a 15m inner buffer to reduce the noise from not agricultural pixels.

Statistics Poland crop yield estimates at NUTS-2 and LAU-1 levels



Parcel- and crop-specific S2 time series with Sen2Agri

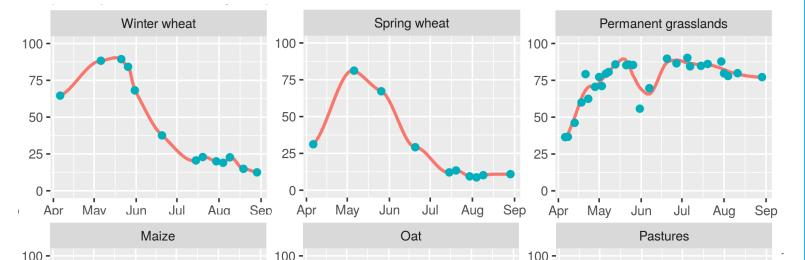
We applied Sen2Agri to perform a crop type classification and to derive NDVI time series for each agricultural field.

Segmentation: ARMA admin. data **Training:** 11000 fields of farmers' declarations Validation: 805 in situ data points

Overall accuracy: 0.76 Kappa: 0.74

	Precision Recall		
	(PA)	(UA)	F1
Buckwheat	0.99	0.98	0.98
		0.00	0.07

The figure below presents the random examples of NDVI mean for individual fields (blue dots). The red curves (smoothed by loess) are added to ease the comparison.



Crop type classification with S1 and S1+S2 data fusion

We performed a crop classification based on time series of Sentinel-1 images:



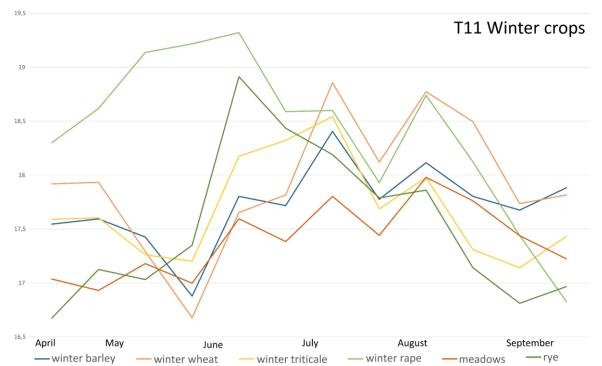
Oat

Rye

Spring wheat

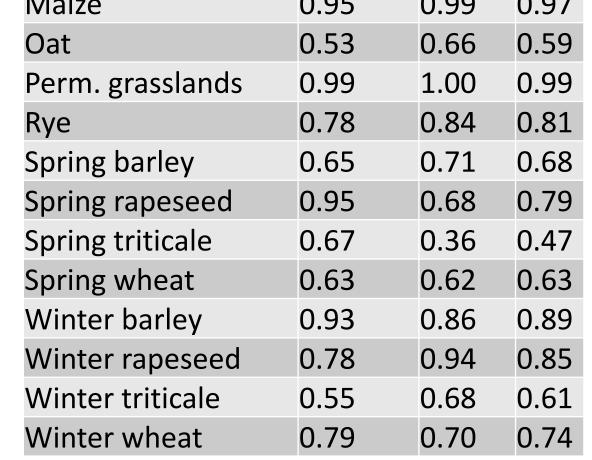
Maize Perm. grasslands Spring barley Spring rape Spring triticale

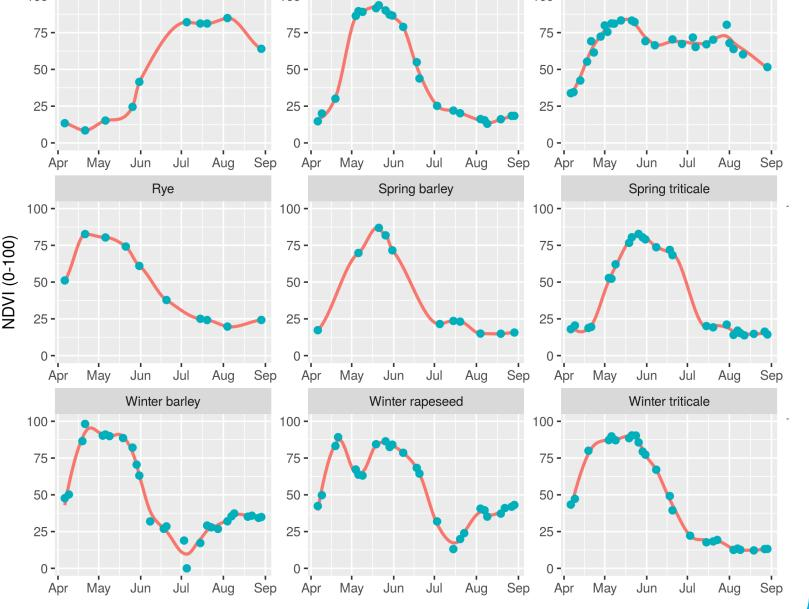
 Comparison of results of the classifications based on the time series of Sentinel-2 and Sentinel-1 images A synergistic classification of time series of Sentinel-1 and Sentinel-2 images (*under* development)



Winter (above) and spring (below) crop types separability shown on time series of the element T11 of Sentinel-1 coherence matrix





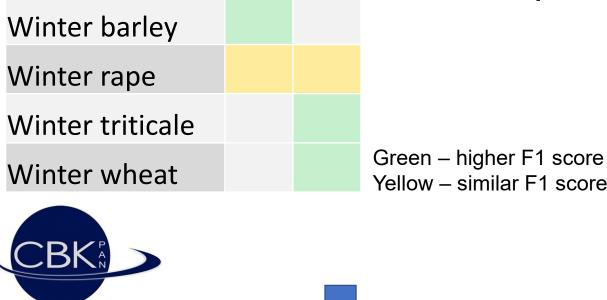


Crop growth monitoring and yield forecasting

We exploit Sentinel-3 OLCI and SLSTR to provide an assessment of apparent crop growth conditions and operational crop yield forecasting that refer to longterm averages (LTA) derived from low-resolution satellite data records.

To this end, we aim at:

- inter-calibration of crop indices in optical and thermal domain derived from Sentinel-3 and reference MODIS/VGT/AVHRR imagery
- testing the crop yield forecasting based on S3-derived OGVI/LST related to MODIS-derived fAPAR/LST LTA, and fitted against the growing degree days



Ecological Focus Areas

- Detection of nitrogen-fixing plants and control of farmers' declarations.
- Feasibility study on detection of other EFA classes within selected NUTS-2

Crop diversification

Development of a special procedure for automatic control of crop diversification within a farm based on the LPIS cadastral data and classification results.

Grasslands monitoring

coherence Sentinel-1 and Sentinel-2 NDVI time series for detecting the used are mowing events. The results are presented on the web map (on the right), where green parcels indicate compliant mown parcels and red not mown noncompliant parcels.





l G i K

Monitoring of agricultural activities

The objective is to develop an operational system for ARMA to monitor agricultural activities at a parcel level. To reach the objective:

- we designed and built a database of S2 derivatives (i.e. radiances, vegetation indices) at a parcel level
- we exploit the Amazon AWS services for a rapid operational extraction of parcel-resolution S2 time series that can serve for crop yield forecasting, detection of agricultural activities and grasslands monitoring
- we develop a methodology for identification of agricultural activities (sowing, harvesting)
- we develop a methodology for identification (yes/no) of catch crops

Examples of S1 and S2 time series of two Polish grasslands. to weather Thanks independent Sentinel-1 it is also possible to A grassland likely unmown. follow the grassland during the status cloudy periods, when Sentinel-2 NDVI data are not available. A grassland that was mown in June 2019. ;;;;;

Project funded by the European Space Agency